2022 Nevada Transportation Conference NDOT Future Projects

Nick Johnson, NDOT Project Management Chief





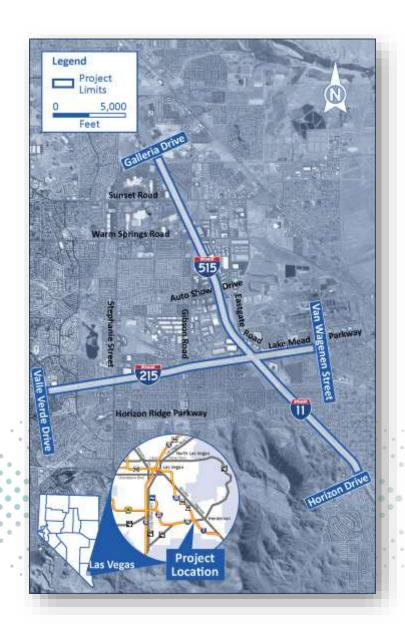
I-15 South Sloan to Warm Springs – Phase 2B



- Widen I-15 to 8 lanes from Blue Diamond to Sloan Interchange
- Includes Auxiliary lanes and HOV lanes
- Final Design Complete/Advertising: Early 2023
- Construction: 2023 2025



I-11/I-515/CC-215 Henderson Interchange



Purpose and Need

- Resolve existing roadway deficiencies in the Henderson Interchange and surrounding roadways;
- Provide transportation improvements to serve existing and future growth areas;
- Restore local traffic connectivity;
- Improve safety and travel time reliability

Project Timeline

- NEPA completion August 2022
- Preliminary Design/ DB procurement 2022 2023



I-11/I-515/CC-215 Henderson Interchange



Proposed Improvements

- Crossover style system interchange
- Braided ramps to Gibson Road and Auto Show Drive
- Reconnection of Lake Mead Parkway and Gibson Road
- Aux Lanes between I-11, Horizon Drive, and the System Interchange

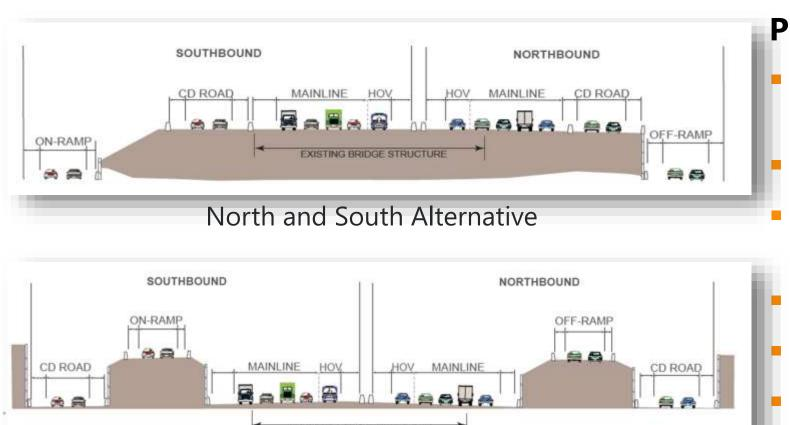
Downtown Access Project







Downtown Access Project



Recessed Alternative

Proposed Improvements:

Collector Distributor roads between I-15 and I-515

Extend HOV network to I-515

HOV Interchanges at Maryland Pkwy and City Pkwy

Improved bike & ped mobility


Improved L&A

Added freeway capacity

Multiple build alternatives being evaluated



Advanced Transportation and Congestion Management Technology Deployment (ATCMTD)





Active Traffic Management: Lane management and variable speed limits

Reduce crashes, fatalities and injuries, reduce congestion and improve reliability, reduce emissions, public access to real-time integrated information, and cost savings



Wrong-Way Driver Warning Systems:

Driver is immediately and aggressively warned by beacons

Reduce fatalities and injuries, Cost savings



Strategic Traffic Management Sites:

Posted messages and law enforcement vehicles at key locations

Reduce crashes, fatalities and injuries, reduce congestion and improve reliability, reduce emissions, cost savings



High-Occupancy Vehicle Detection:

Vehicle Occupancy and HOV performance

Reduce congestion and improve reliability, reduce emissions, optimize multi-modal performance, improve access to alternatives, cost savings









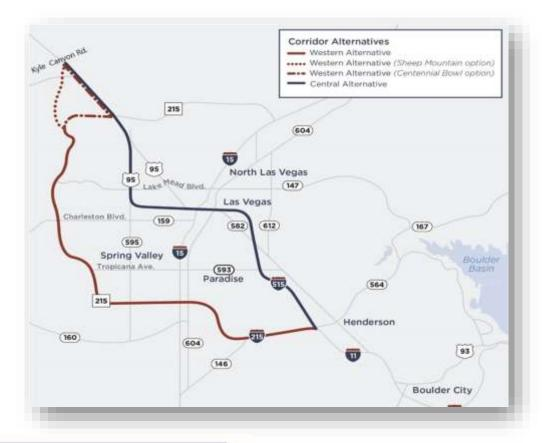


Advanced Transportation and Congestion Management Technology Deployment (ATCMTD)



I-11 Las Vegas Corridor Study

- I-11 PEL Study will identify corridor alternative for Interstate I-11 through the Las Vegas metropolitan area
- Henderson Interchange to Kyle Canyon Road on US 95
- Western Corridor Alternative (I-215 and CC 215)
- Central Corridor Alternative (I-515 and US 95)

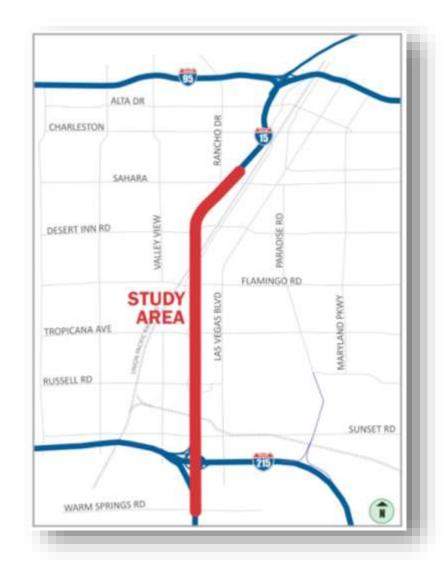






I-15 Central Corridor

- Feasibility Study recently completed Fall 2021
- I-15 from Sahara Avenue to Flamingo Road
- Optimize efficiency & traffic capacity of I-15 & adjacent interchanges
 - Sahara Ave, Spring Mountain Rd, Flamingo Rd
- Improve safety for pedestrians and automobiles
- Inclusion MLK Extension along westside of I-15
- NEPA to begin End 2022 Early 2023







Reno Spaghetti Bowl



Reno Spaghetti Bowl – Phase 2

Proposed Improvements:

- Provide 2.5 miles of additional capacity from east of Spaghetti Bowl to East McCarran Blvd
- 4th/Prater and Rock Blvd access will be combined at new Kietzke Interchange
- Frontage roads will connect Kietzke and Rock Blvd
- 16 new structures
- Preliminary Design 2021 2022

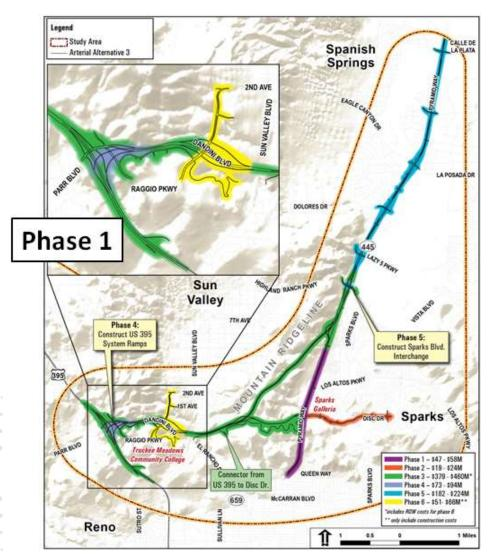




US 395-Pyramid Highway Connector – Phase 1

Phase 1 Improvements

- Widen 1.6 miles from Queen Way to Los Altos Parkway from four to six lanes
- Reconstruct 0.75 miles of four-lane roadway from Los Altos Parkway to Golden View Drive
- Install smart traffic signals, bicycle lanes, sidewalk, shared-use path, screening/sound walls and enhanced drainage infrastructure





US 395-Pyramid Highway Connector – Phase 1





- Final design: fall 2019 – summer 2022
- Construction: spring 2023 – winter 2025
- \$55 M \$60 M Construction
- \$23 M federal BUILD grant
- Other federal, state, and local funds



US 395 North Valleys (Phases 1b & 2)

PHASE 1b IMPROVEMENTS

*Anticipated to bid in December 2022, construction in 2023



Widening of U.S. 395 to three lanes between North McCarran Blvd. and Golden Valley Rd

Construct auxiliary merging lanes between freeway ramps in both directions



 Construct a northbound "braided" freeway ramp between the Panther Valley on-ramp and Golden Valley Road

Note: Information is preliminary and subject to change

PHASE 2 IMPROVEMENTS

*Anticipated construction in 2026.



Improvements on US 395 from Golden Valley interchange to Stead interchange

- · Signalizing Golden Valley interchange
- · Roadway rehabilitation in both directions



Roadway rehabilitation (both directions)

· Add one general purpose lane in each direction



Note: Information is preliminary and subject to change



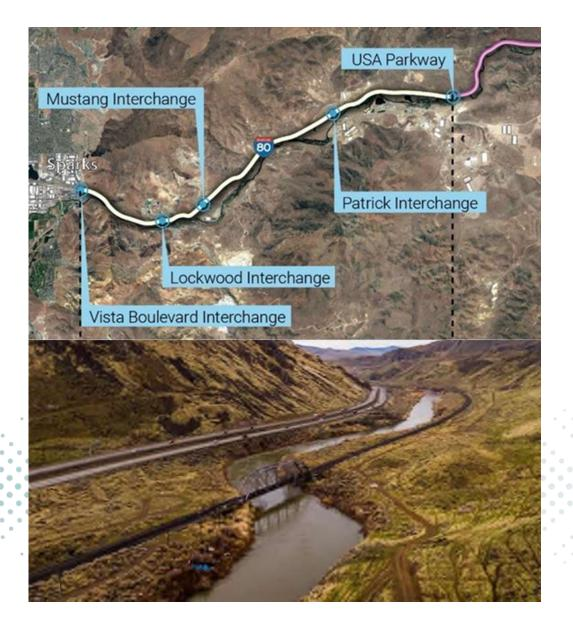








I-80 East Vista Blvd to USA Parkway



- I-80 Corridor Study completed in Jan. 2020
- Identified the need for I-80 between Sparks and Tahoe-Reno Industrial Center (TRIC)
- NDOT conducted additional scoping/safety analysis to for the 13-mile corridor
 - Widening from 4 to 6 lanes, shoulders for emergency access
 - Interchange and ramp improvements
- NEPA (Environmental Assessment) TBD
- Anticipated construction TBD

